From: stuart petersen Sent: Monday, December 11, 2023 5:03 PM To: Berkhout, Keith; VanKerkhoff, Mark Subject: EX: Special Use Permit 4616

Please find the attached to include in the record at tomorrow's county board hearing.

Attorney Stuart A. Petersen P.O. Box 431 North Aurora, IL. 60542

Ph: 630-820-0333 Cell: 630-542-3360

This electronic mail message contains PRIVILEGED AND CONFIDENTIAL INFORMATION intended only for the use of the addressee(s) named above. If you are not the intended recipient of this electronic mail message, or the employee or agent responsible for delivering it to the intended recipient, you are hereby notified that any unauthorized disclosure, dissemination, distribution, copying of this electronic mail message is strictly prohibited. If you have received this electronic mail message in error, please immediately notify us by telephone and permanently delete this electronic mail message from your server or machine. Thank you.

### LAW OFFICE OF STUART A. PETERSEN

Stuart A. Petersen

E-Mail stufight63@gmail.com P.O. Box 431 North Aurora, Il. 60542 Ph: 630-542-3360

December 11, 2023

Kane County Board:

Sent via email to all Kane County Board Members and Kane County Zoning Department.

RE: Solar Farm Petition Special Use Petition 4616 and General notice provisions for special use permit applications to governmental agencies

Dear Kane County Board Members:

As you may be aware I am attorney Stuart Petersen representing the owners Aquaviva Winery and the adjacent property to property set forth in special use petition 4616 and object to the Special Use Permit being granted or issued. This letter addresses the inadequacy of Special Use Petition 4616.

Amongst one of many objections and concerns is the method of notifying adjacent property owners and property owners located within 250 feet of the subject property along with notices to interested governmental agencies.

I have noticed that the certificate of service is lacking and in some other petitions were completely left blank.

Specifically, as to petition 4616 another property owner who reviewed the file indicated that it appears no certificate of service was timely filed prior to the first ZBA meeting on September 14, 2023.

Attached as Exhibit "A' is a portion of the Transcript from the original ZBA held on September 12, 2023 in which a Ms. Cimmarrusti addressed concerns about temperature changes to the immediate area and its effects on grapes. She also addresses concerns regarding the vegetation proposed, as it attracts rodents that feed on grape vines etc.

This proposed use has the potential to harm the adjacent vineyard grapes and vines

Attached as exhibit "B" is a study from the University of Rode Island that indicates the following:

1. Homes within a tenth of a mile of the installations declined by 7%.

2. Not every property is affected in the same way, however. The biggest negative impacts were in suburban communities when a solar array was installed on a farm or forested property. "When a farm or forest is developed into solar and there is a scarcity of that type of land in the area, you get a double negative – you lose the farm and forest amenities that are highly valued, and you get the disamenities of a solar development," Lang explained. "Losing that natural area and replacing it with something industrial is where the biggest negatives arise."

In those circumstances, the researchers found that housing prices within a mile of the solar installation declined by 5%.

Petition 4616 is clearly with a tenth of the mile to the adjacent property owners land and will adversely effect the value of the adjacent property owners land.

At the last hearing in front of the ZBA, Board Member Micheal Stoffa stated he found it hard to believe the Kaneville Fire Department had no response or concerns regarding the Petition. See the attached Exhibit "C" from the November 13, 2023 ZBA.

Prior to Development Committee I spoke to Captain Kovach of the Kaneville Fire Department who has indicated he upon review only received an email notice from the Kane County Zoning Department a petition was pending and was not asked by the Zoning Department nor the Petitioner about the Fire Departments concerns regarding the special use permit application.

This seems to becoming a pattern as I also spoke to Chief Peterson from the Maple Park Fire Department and he indicated his department did not receive notice from the Petitioner on this project but more importantly and was not asked by the Zoning Department nor the Petitioner about the Fire Departments concerns regarding the Special Use Permit application Petition 4609, which is subject to a pending lawsuit. Note the Petitioner in 4609 is part of the "KaneSolar" LLC group.

The pattern I have observed in the petition I appeared on and others I observed is that if a government agency having not responded to alleged service of notice is that the ZBA seems to take the position they must have not objections or concerns which now is clearly becoming not the case, especially when it is coming to the Fire Departments. The Zoning Department should be affirmatively getting written responses from the interested governmental agencies or seek them out and/or requiring the Petitioner to provide written documentation as to the interested governmental agencies position relating to the petition.

Petition 4616 submitted plans clearly does not come anywhere close to meeting the criteria in of A, D and E of **25-4-8-2** set forth below.

Captain Kovach has now since submitted his concerns upon his own investigation into the Plan submitted to County for this petition. I anticipate him to be present and speak about his concerns at the County Board Meeting. His concerns include but are not limited to the following:

"The control of brush fires to facility and surrounding properties is a specific concern of Kaneville Fire (KFPD) -- the installation in Lily Lake experienced a fire, illustrating this is not a low-frequency/low-risk concern

-- KFPD requires approved access for firefighting for all construction and demolition sites, including permanent, <u>maintained</u> and sufficient access roads

-- The "gravel access road" is shown to be in excess of 300'. This appears will be a dead-end access road in excess of 150' which would fall under International Fire Code (IFC) Appendix D, Table D103.4 for width and turnaround provisions which are not in the current plan.

-- KFPD requests information whether the detailed "20' perimeter access pathway" is intended for fire department access, and if so, includes these same requirements for the pathway

-- Minimum width of access roads to be 20' with a minimum 26' turning radius

-- Access roads must support a minimum of 75,000 pounds and be maintained for fire department access at all times of the year

-- Any fencing and gate access must provide a minimum opening of 20' in width to allow fire apparatus entry

-- Keybox and keys for access must be provided as specified by Kaneville FPD (IFC 506) -- Training and written safety instructions for disconnection of photovoltaic

equipment must be provided to KFPD along with any required equipment

-- KFPD requires a copy of final plans and the ability to comment further

-- All plans and facilities must meet all applicable codes, such as building and fire codes

-- KFPD requests plans for control of weeds, groundcover, etc. within the facility that will minimize the chance and extension of brush fires within this and adjoining properties -- KFPD requests plans to maintain the access roads during winter and summer"

The Board should note that the Petitioner does no even know if IDOT will grant the and egress or ingress off of Route 38, which is also reflected in the Transcript attached as Exhibit "C"

These issues such as Fire Department concerns which involve life/safety matters and IDOT should have been addressed and resolved by the Petitioner prior to the ZBA even reviewing the 4616 Petition. They were not. The Petition in 4616 does address these concerns and does not even provide for the majority of them.

As to the 50-foot setback requirement it appears that cannot be meet by the Petitioner as there are facilities located in the area designated for ingress and egress, which are facilities under the definitions of the State Statute and Kane County applicable ordnance an as the "flagpole" is only 60 feet wide between adjacent landowners a 50-foot setback

cannot be meet by the Petitioner. See attached Exhibit "D", which helps explain this as well as issues concerning vegetative screening and land use concerns.

Additionally, it appears that the Plan as submitted also only calls for a 6-foot-tall screening fence when the ordinance indicates a minimum 8 feet. The Kane County Ordinance is as follows:

"Fencing: The Project is required by the National Electric Code to have security fencing at least 7 feet in height. Further, Kane County Ordinance 25-5-4-9, Section Q., Paragraph 1. states "A fence of at least eight (8) feet and not more than twenty-five (25) feet in height shall enclose and secure the Commercial Solar Energy Facility."

The Petitions being submitted by the "KaneSolar" LLCs are almost all identical and contain nothing but conclusions with no factual basis for these conclusions.

The factors to be considered by the Board are as follows:

"

### 25-4-8-2: PUBLIC HEARING:

Uses as hereinafter enumerated, which may be proposed for classification as "special uses" shall be considered at a public hearing before the zoning board, and its report of findings of fact and recommendations shall be made to the county board following the public hearing; provided, that the county zoning board, in its report of findings of fact and recommendations to the county board, shall not recommend a special use unless the zoning board shall find:

- A. That the establishment, maintenance or operation of the special use will not be unreasonably detrimental to or endanger the public health, safety, morals, comfort or general welfare;
- B. That the special use will not be injurious to the use and enjoyment of other property in the immediate vicinity for the purposes already permitted, nor substantially diminish and impair property values within the neighborhood;
- C. That the establishment of the special use will not impede the normal and orderly development and improvement of surrounding property for uses permitted in the district;
- D. That adequate utility, access roads, drainage and/or other necessary facilities have been or are being provided;
- E. That adequate measures have been or will be taken to provide ingress and egress so designed as to minimize traffic congestion in the public streets and roads;

F. That the special use shall in all other respects conform to the applicable regulations of the district in which it is located, except as such regulations may in each instance be modified by the county board pursuant to the recommendations of the zoning board of appeals. "

Note the County Board can only consider the Petition and plans as submitted. The "BURDEN" to prove these above is on the Petitioner. These plans are woefully inadequate. I predict the Petitioner will indicate that they will meet all requirements without any definitive plan to do so other than a promise such as " the best management plans available" or " the best practices" which is insufficient. The Petitioner cannot amend its Petition and Plan and the County Board hearing on December 12, 2023.

Furthermore, there is no question cutting off the easement access to the other concerned property owners will make their property that is farmed worthless, as it will no longer be able to be used as farmland as it will be landlocked. The alternative methods for access proposed by the Petitioner are not economically feasible if allowed at all. Additionally, a variance for said access will likely be denied.

Note the County Board can only consider the Petition and plans as submitted. These plans are woefully inadequate.

It is clear that the plans as submitted by the Petitioner fails under the 6 requirements in that:

- A. That the establishment, maintenance or operation of the special use will be unreasonably detrimental to or endanger the public health, safety, morals, comfort or general welfare;
- B. That the special use will be injurious to the use and enjoyment of other property in the immediate vicinity for the purposes already permitted, nor substantially diminish and impair property values within the neighborhood;
- C. That adequate utility, access roads, drainage and/or other necessary facilities have been or are not being provided;
- D. That adequate measures have not been and will not be taken to provide ingress and egress so designed as to minimize traffic congestion in the public streets and roads;

Petition 4616 should be denied by the County Board.

Sincerely,

Stuart A. Detersen

Stuart A. Petersen



1 walking distance. 2 The issues here are shared by all of the 3 residents. As the zoning review committee, it is 4 not responsible nor ethical to agree to place your 5 residents and the constituents to these risks and 6 undue financial hardship. You have no choice but 7 to ethically vote to reject Petition 4616. 8 Thank you, Honored Committee Members. 9 CHAIRMAN PLONCZYNSKI: Thank you. 10 Over there, ma'am. MS. CIMMARRUSTI: Good evening. I wanted 11 12 to -- oh, Denise Cimmarrusti, 317 East South Street, Elburn, Illinois. 13 14 I wanted to just kind of touch base on 15 something and give everybody a little background. 16 I work with the Brandonisios to establish their 17 vineyard. So I'm not sure how many are familiar 18 with grapes and their growing, and I won't bore 19 everybody with the details, but having a solar 20 farm that close to a vineyard is of great concern 21 to the Brandonisios and myself. 22 We don't know what the impact of it is. 23 Solar panels, from what I have been gathering 24 recent information on shows that the ambient

1	temperature of solar panels heats up to around
2	35 degrees. And you may not think that's great,
3	but in the early spring when grapes are still
4	dormant, just a slight fluctuation of warm
5	temperatures, with having wind blowing off those
6	panels toward the vineyard might be enough to
7	cause an early bud break. And as was touched on
8	earlier, having an early bud break could be
9	detrimental to the first bud.
10	Grapes can break out several times. The
11	first time they break out you lose the great
12	majority of the crop. If it were to happen again,
13	you'd get a very small crop. If it happens a
14	third time in a short you know, in that same
15	season, you'll lose the whole vine.
16	Grapes take seven years to start before
17	they'll actively produce, so we do have a lot of
18	great concern that having that solar panel that
19	close and not knowing the extent of, you know,
20	what ifs could be very problemsome to the vineyard.
21	There was also mention of ground cover
22	crops, and I just thought of that when that was
23	mentioned earlier. Cover crops have a tendency to
24	harbor rodents like voles and field mice, and

1	th <mark>ose types of animals do chew vines and fruit</mark>
2	trees, and that's exactly what the vineyard and
3	the fruit trees in the Brandonisio property contain.
4	So I would vote no just for that sheer
5	fact that we don't really know the repercussions
6	of having that solar field so close by.
7	Thank you.
8	CHAIRMAN PLONCZYNSKI: Thank you. Is that
9	everybody?
10	(No response.)
11	CHAIRMAN PLONCZYNSKI: Going once, going
12	twice.
13	Anybody
14	AUDIENCE MEMBER: Excuse me.
15	CHAIRMAN PLONCZYNSKI: on the Zoom call
16	hold on a second.
17	Anybody on the Zoom call want to say
18	anything?
19	(No response.)
20	CHAIRMAN PLONCZYNSKI: Go ahead, sir.
21	MR. JOHNSON: Good evening, thank you for
22	letting me speak. My name is Richard Johnson.
23	I'm one of the petitioners, and I appreciate Andy
24	speaking on our behalf earlier.

PLANET DEPOS 888.433.3767 | WWW.PLANETDEPOS.COM 54

12/11/23, 3:21 PM THE UNIVERSITY OF RHODE ISLAND

### **Rhody Today**

URI > Rhody Today

Media Contact: <u>Todd McLeish</u> 401-874-2116


September 30, 2020



Share:

### URI researcher: Housing prices decline within mile of solar energy arrays

'We need to be smarter in siting solar installations'



KINGSTON, R.I. – September 30, 2020 – A study of the impact of utility scale solar power installations on nearby housing prices by University of Rhode Island economists found that house prices within a mile of a Rhode Island or Massachusetts solar array declined by an average of 1.7%. Homes within a tenth of a mile of the installations declined by 7%.

Those are among the findings of a report issued today by Corey Lang, URI associate professor of natural resource economics, and doctoral student Vasundhara Gaur. They discussed their study last night as part of a virtual lecture series sponsored by the URI Cooperative Extension.

"Utility-scale solar energy has been growing in southern New England over the past several years, and while it's a really good thing to transition away from fossil fuels, it also comes with a new set of challenges," said Lang. "It has become a contentious land-use issue because solar arrays take up quite a bit of land per unit of energy produced."

The biggest issue of contention between residents and solar developers is siting, according to Lang. The easiest and cheapest locations for installing solar arrays are on farmland and forested properties, and yet those are areas particularly prized by residents, who would prefer that the installations take place on previously developed properties.

To better understand these issues and their financial impact on housing values, Lang and Gaur reviewed 400,000 housing transactions between 2005 and 2019 within three miles of one of 284 sites where a solar array would eventually be installed.

"Solar power has benefits, and most people are aware of those benefits, but there are some downsides to living near a large array. It's an industrial-looking land use, and there are ecological concerns associated with them, and people may not want to live nearby," Lang said. "We wanted to understand how nearby property values respond when a solar array is built."

By looking at how housing prices changed from before to after the installation of a solar array, the researchers found that property values within one mile declined by an average of \$5,751 or 1.7%. This translates into approximately \$279 per year that buyers are willing to spend on a home purchase to avoid living near a solar installation.

"That's not an enormous figure, but if you sum all of the properties within one mile of an array, that number becomes pretty big in terms of the total loss of value," Lang said.

Not every property is affected in the same way, however. The biggest negative impacts were in suburban communities when a solar array was installed on a farm or forested property.

"When a farm or forest is developed into solar and there is a scarcity of that type of land in the area, you get a double negative – you lose the farm and forest amenities that are highly valued, and you get the disamenities of a solar development," Lang explained. "Losing that natural area and replacing it with something industrial is where the biggest negatives arise."

In those circumstances, the researchers found that housing prices within a mile of the solar installation declined by 5%.

By calculating the value of the reduction in carbon emissions from the solar installation and comparing it to the loss in housing value due to the installation, Lang said that the benefits of solar energy installations are outweighed by the costs to nearby property owners.

"What this means is that we need to be smarter in siting our solar installations," Lang said. "We should be building in areas that don't have a lot of properties close to the array. And not building on farm and forest land in nonrural areas would significantly help the calculation.

"If we can incorporate people's preferences into siting decisions and into the benefit-cost analysis, then we can flip this result and the global benefits of solar installations will outweigh the local disamenities," he added.

Lang's next study will examine how best to incorporate people's preferences for specific solar array attributes into siting decisions. Both projects are funded by a grant from the U.S. Department of Agriculture.

### [CLICK HERE TO DOWNLOAD THE REPORT]

Copyright © University of Rhode Island | University of Rhode Island, Kingston, RI 02881, USA | 1.401.874.1000 URI is an equal opportunity employer committed to the principles of affirmative action.



Г

### Transcript of Public Hearing - Petition No. 4616 Conducted on November 14, 2023

1	they're smaller; they're about 10 acres in size
2	but very, very similar to these, I have seen that
3	Chisago County assessor and other people in the
4	County have very closely watched property values
5	related to our projects as well as a very large,
6	several-hundred-acre commercial solar project that
7	was approved and has been operating in Chisago
8	County since 2016/2017 time frame, and they have
9	seen no impact to residential property values
10	anywhere near the solar projects.
11	MEMBER STOFFA: What is the width of the
12	access road off of Illinois Route 38?
13	MR. MELKA: We would build about 12 feet.
14	The easement itself is sorry; not easement
15	the flagpole is 60 feet.
16	MEMBER STOFFA: You do not have permits
17	yet from IDOT?
18	MR. MELKA: Correct. Blair and Rich
19	previously worked with IDOT to get their existing
20	one, and that is one of the stipulations that I
21	believe will be in place that KDOT has already
22	recommended as a stipulation for our project.
23	MEMBER STOFFA: So the flagpole technically
24	do <mark>esn't exist yet?</mark>

PLANET DEPOS 888.433.3767 | WWW.PLANETDEPOS.COM 82

		05
1	MR. MELKA: It very much exists. It's	
2	Blair and Rich's property.	
3	MR. STOFFA: It exists on their property	
4	the 12 feet you're talking about developing?	
5	MR. MELKA: They own a 60-foot width from	
6	38 down to their 38-acre farm field, 38 and change.	
7	We would anticipate constructing an access road	
8	about 12 feet wide. We sometimes like 15 feet,	
9	but, you know, it's in that 12- to 15-feet range	
10	for our long-term access to the solar facility.	
11	It would terminate in a turnaround. You can see	
12	there up in the northeast corner of the solar	
13	array there's a turnaround there, and then ComEd	
14	would extend a line and a few poles in that area,	
15	as well, <mark>to connect to our main power transformer</mark>	
16	and the rest of the equipment which would be	
17	within the site itself and also 50 feet back from	
18	any property lines.	
19	MEMBER STOFFA: And the Kaneville Fire	
20	District had no comments on this?	
21	MR. MELKA: As far as I know. That was	
22	what we heard from staff.	
23	MEMBER STOFFA: I think that needs to be	
24	investigated, also. I can't believe Kaneville	

hasn't got a comment on that because that does not 1 2 allow enough access. 3 MR. MELKA: The 12 feet? MEMBER STOFFA: Yeah. That's a driveway. 4 I just don't understand why Kaneville wouldn't 5 6 have already put something in. 7 AUDIENCE MEMBER: I can --8 CHAIRMAN PLONCZYNSKI: We're done with the 9 public part. AUDIENCE MEMBER: We can answer that 10 11 question. 12 AUDIENCE MEMBER: I can answer that question. They didn't talk to Kaneville. I 13 14 talked to the fire chief. 15 MR. MELKA: I made no representation that 16 I spoke with anybody from Kaneville. 17 CHAIRMAN PLONCZYNSKI: This one is Elburn Countryside. I'm looking where it went to. 18 MEMBER STOFFA: It's a Kaneville address. 19 20 Elburn is adjacent to, so they would --21 CHAIRMAN PLONCZYNSKI: Let me see which 22 fire district got it. 23 MR. MELKA: I have experience with fire 24 departments commenting on solar facilities like

### PLANET DEPOS 888.433.3767 | WWW.PLANETDEPOS.COM

84

	Conducted on November 14, 2023 85
1	these. I've never had anybody ask for more than a
2	12-foot-wide road or roughly around there, you
3	know, for ambulance access.
4	
5	MEMBER STOFFA: I will speak to this.
	CHAIRMAN PLONCZYNSKI: It says Kaneville
6	Fire District got the certified letter.
7	MEMBER STOFFA: I'm retired from Elburn
8	and I completely am amazed that Kaneville doesn't
9	have any comments, but you have to take into
10	consideration it is a very small fire district,
11	but I think their attorney would want to speak on
12	behalf of this item.
13	MR. MELKA: I'd be happy to include that
14	as a stipulation of our approval that we have
15	further conversations that we have
16	conversations
17	MEMBER STOFFA: In this day and age you
18	don't do stuff without comments from the fire
19	district, who with this liability and danger as
20	far as people working on this type of equipment to
21	have access in, not only for fire service of
22	course, dealing with solar farms is so different
23	than anything we ever dealt with years ago in the
24	fire service, but as I teach at the university,

Transcript of Public Hearing - Petition No. 4616

Г

1	this 12-foot roadway just doesn't
2	MEMBER ARIS: Mr. Chairman
3	MEMBER STOFFA: I think we need to talk
4	MEMBER ARIS: did we send it to Kaneville?
5	CHAIRMAN PLONCZYNSKI: Yes.
6	MEMBER ARIS: So we sent it to Kaneville.
7	MEMBER STOFFA: Well, I'm deeply concerned
8	that you didn't get the answer we needed.
9	CHAIRMAN PLONCZYNSKI: We can follow up.
10	We can make that a stipulation.
11	MEMBER ARIS: We can make that a stipulation.
12	MEMBER ARMSTRONG: Circling back to the
13	aspect of sending, did we not cover in our last
14	meeting the requirement that something needs to be
15	certified or not? The gentleman made an assertion
16	again that it needed to be certified.
17	MEMBER STOFFA: I think Keith said he's
18	going to check into that.
19	MEMBER WILSON: I think it said they had
20	to certify that they had sent it to those people.
21	It didn't say they had to send it via certified;
22	they just had to certify that they had sent
23	something to those organizations.
24	(Simultaneous speaking.)

1 CHAIRMAN PLONCZYNSKI: They don't require 2 the green cards, Stuart. MR. PETERSEN: I understand that but check 3 4 the file. The certificate that you're supposed to have isn't even in there or the mailing to the 5 6 fire departments. 7 CHAIRMAN PLONCZYNSKI: We'll check with it. 8 MEMBER ARMSTRONG: I had one other -- I 9 lost my train of thought there. I had one other 10 thing to ask there to follow up with, but I lost may train of thought; I'm sorry. 11 12 CHAIRMAN PLONCZYNSKI: That's okay. 13 Anybody else have any questions? 14 No, we're done, ma'am, with the public end 15 of it. 16 I just want to ask the question. When you 17 get into the findings of fact regarding the special 18 use, how are you going to meet the Finding of Fact B that the special use will not be injurious to the 19 20 use and enjoyment of the property in the immediate 21 vicinity for the purposes already permitted nor 22 substantially diminish and impair property values within the neighborhood? 23 24 MR. MELKA: I believe that the ZBA has

### PLANET DEPOS 888.433.3767 | WWW.PLANETDEPOS.COM

87

Г

1	seen extensive evidence from all the different
2	solar projects that you reviewed that there's no
3	substantial diminishment of neighboring property
4	values.
5	With regards to the use and enjoyment of
6	property, I believe we have established that
7	there's no impact to the use. All these
8	properties, we have no impact on their ability to
9	use their property as they see fit.
10	We're not impacting anybody's reasonable
11	access. Just because they've used it a few times
12	for convenience doesn't mean it's an established
13	use that we would be impeding.
14	I don't believe there is an impact, and if
15	the Board feels otherwise, I would like to hear
16	what you believe the impact or failures of our
17	ability to meet that finding of fact are so that
18	we can address them through modifications or
19	stipulations if need be.
20	CHAIRMAN PLONCZYNSKI: Again, regarding
21	the findings of fact of the special use and what
22	Mike has brought up with adequate measures have
23	been taken regarding ingress and egress design to
24	minimize public congestion on the public streets



### This application does NOT meet Illinois State and Kane County Special Use application: #4616 regulations

- 50 ft setback from non participating Vegetative screen сi
- 3. Land Use results
- \* Legal action re: Easement/land dispute

## 50 ft setback from non participating


IL Public Act 102-1123

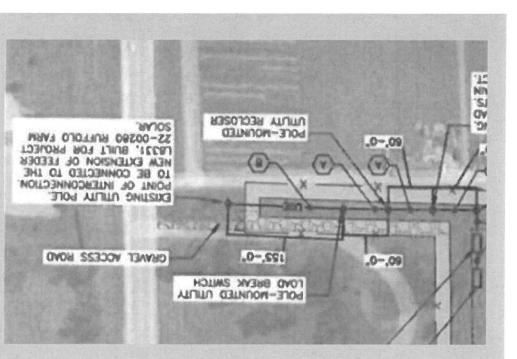
### Page 15-16

Boundary Lines of 50 feet to the nearest Nonparticipating Property point on the distances measured from the nearest edge of any component of the facility: (3) a commercial solar energy facility to be sited as follows, with setback property line of the nonparticipating property

Page 10:

"Supporting facilities" means the transmission lines, substations, access roads.





## Soil Interpretations: Lawn and Landscaping

- Page 19
- Red means Very Limited, and poor performance and high maintenance are to be expected.

"Lawns and landscaping require soils on which turf and ornamental trees and shrubs can be established and maintained." A continuous vegetative screen of trees, per the IL and Kane County laws, would be almost impossible to establish and maintain along the majority of the eastern and southern edges of the property.



Lawns and landscaping require soils on which turf and cornental trees and shrubs can be established and maintained. Irrigation is not considered in the arrings. The ratings are based on the soil properties that affect plant growth and trafficability after eggetation is established. The properties hat affect plant growth are philacidic or alkaline conditions); depth to a water table ponding, depth to bedrock; the available water capacity in the upper 40 inches; and the content of calcium carboate. The properties that affect planting are flooding, depth to a water table, ponding, dopth to a water table, ponding, dopth to a water table, ponding, dopth to a


be expected. Red represents VERY LIMITED, and pool performance and high maintenance are to be subsected.

nd fair performance and moderate maintenance car


See the preceding Solls Section for more information concerning soil limitations.

19

## Soil Interpretations: Lawn and Landscaping



My full western property line.



The only trees are in that yellow area. Grew with little/no maintenance.

Kane Co. #5007, page 24, Design and Installation


Vegetative Screening: A vegetative screen shall be provided for any part of the Commercial Solar Energy Facility that is visible to Non-participating Residence(s). The landscaping screen shall be located between the required fencing and the property line of the participating parcel upon which the facility sits. The vegetative screening shall include a continuous line of native evergreen foliage and/or native shrubs and/or native trees.

maintenance are to be expected.



### **Cortland Township - Dekalb County**

- 2 megawatt facility
- Airport Road and Bethany Road Approved February 11, 2019






# Soil Interpretations: Solar Array, Soil-based Anchoring Systems

- Page 20
- Red means Very Limited, and poor performance and high maintenance are to be expected.

74.7%, the majority of the property, falls in the VERY LIMITED category when specifically talking about installing solar arrays.

This property is not suited for a commercial solar installation.



Ground based solar arrays are sets of photovultal cound based solar arrays are sets of photovultal coninstallations consist of a activity gost an allowing or plot. These installations consist of a activity gostem tather foundation structures that hold the rading system to the ground Two basic methods are used to hold the systems to the employe driven hiels, screw auges, or concrete piers foundation. The other basic anchoring system utilities foundation. The other basic anchoring system utilities precast ballisted footings or ballanted tarso on the sol confort and pooling, and souther array to more. The lite conforted more than arrays to the basic arbitrar are foundation. The other basic anchoring system are conforted more than arrays to the basic on the sol of the sole stope screws are array to be basic.

component source source equipment for hauling components and either chring plat. Luming helices, or boring holes to instail the anchoring apparatus. The high-water table is often a limiting factor in Kane County. Kress not shaded represent NOT LIMITED, and good kress not shaded represent NOT LIMITED, and good

Performance and very low maintenance can be performance and very low maintenance can be expected. Yellow represent SOMEWIAT LIMITED, and the performance and moderite maintenance can be expected. Red represent YERY LIMITED, and boor performance and bigh maintenance are to be expected. See the preceding Solf Section for more information concerning Solf Section for more information

## Prime Farmland - Land Evaluation and Site Assessment

- Page 23
- Pink means prime farmland 22%
- Purple means prime farmland if drained 57%

Based upon the LESA score of 84, and the Kane County Land Evaluation and Site Assessment, this tract warrants Moderate Protection effort from development. Sites with a LESA score of 85 or greater are considered to warrant protection. This site is 1 point away and within the margin of error.

79% of this property is prime/prime if drained farmland.

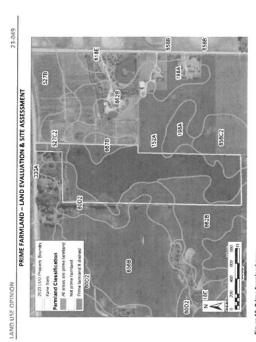


Figure 16: Prime Farmland map

eveloped and adopted by Kane County in 2003. LESA

Theme Farmation is a designation assigned by the U.S. Department of Agriculture defining land that has the best combination of physical and chemical characteristics for producing door feed, longe, fand and objected crops and is also available for these and uses. The Print Earmand designation is assigned to each outing.

In addition to Prime Farmiand, there is Farmland of a addition to Prime Farmiand, there is Farmland of mportant Farmland is designated for soits that are giventy cardinated to edinition of Prime Farmland. Prime and Important Earmand are volubable for Kan courty agriculture, ag industry, and county ta base or oder to poter the east frammand, are solution and Site Assessment (LESA) system was evaluable.

event in the second second and the conduction of the second secon

